GEOSITE: 2

WREN'S NEST

The geology of Wren's Nest National Nature Reserve



Black Country
UNESCO Global Geopark Project



WREN'S NEST

WREN'S NEST NATIONAL NATURE RESERVE IS A GEOLOGICAL SITE OF EXCEPTIONAL IMPORTANCE AND IS ONE OF THE MOST NOTABLE GEOLOGICAL LOCATIONS IN THE BRITISH ISLES.

It is internationally famous for its large numbers of beautifully preserved Silurian limestone fossils, collections of which can be found in museums throughout the world. Over 700 fossil species are known at Wren's Nest and Dudley was the first place in the world where a third of these were found.

In recognition of its geological significance, Wren's Nest was declared a National Nature Reserve in 1956 and also a Site of Special Scientific Interest in 1990.

SILURIAN TIMES

Wren's Nest and Mons Hill are composed of Wenlock limestone deposited approximately 428 million years ago



when the area now known as Dudley was covered by a shallow, tropical sea. The limestone contains the remains of ancient sea creatures that inhabited the area during a period in geological history known as the



'Silurian'. At this time Britain was situated south of the equator and there was very little life on the land. Coral reefs provided homes for many species of animal, a number of which have been preserved as beautiful fossils.

At Wren's Nest it is easy to find fossils in the loose material on the floor of the quarries and in the fossil trench. The types of fossil that can be found include



Calymene blumenbachii The Dudley Bug

compound corals such as chain coral, solitary 'rugose'



Leptaena depressa a common brachiopod

corals, sea lilies or crinoids, and abundant brachiopods. Trilobites are probably the most famous of our fossils, especially the 'Dudley Bug' as nicknamed by quarrymen in the 19th century. These look a bit like modern woodlice but are actually more closely related to

found. These were more prevalent in Silurian times than modern-day bivalves like oysters and mussels.

Occasionally you can find a gastropod or early sea snail. Ammonites appeared much later in the fossil record during Cretaceous and Jurassic times and cannot be found at Wren's Nest. Wren's Nest also had sea scorpions and hard-shelled relatives of the squid and cuttlefish inhabiting the reef, however these are much

crabs. Several types of brachiopod or seashell can be

harder to find.




INDUSTRIAL TIMES


Wren's Nest played a vital role in the industrial development of the Black Country. The limestone was first exploited as a source of building stone, then for lime mortar and agricultural fertiliser. During the height of the industrial revolution up to 90,000 tons of rock were removed annually from Wren's Nest and used in the many local blast furnaces. The lime ash acted as a flux, driving off the impurities in the iron-making process. Mining and guarrying ceased in 1924, leaving the hills honeycombed with a network of underground workings and caverns. However, without the industrial revolution, the rocks at Wren's Nest might never have been exposed or the fossils discovered. It was during the mid-1840s that many of the best fossils were found, including the Dudley Bug trilobite, which became an important local symbol and was once featured on the town's coat of arms.

The first Abraham Darby, the father of the industrial revolution, was born at Wren's Nest in 1678 and reputedly learnt the secrets of how to smelt iron with coke from his great uncle Dud Dudley. The Darbys later moved to Coalbrookdale in Shropshire to develop these techniques and went on to construct the famous Ironbridge in 1781. Wren's Nest has numerous archaeological points of interest including several early lime pyes for burning limestone which date from mediaeval times and some later brick-lined draw kilns which are listed features. In recognition of Wren's Nest's contribution to the lime industry and development of the Black Country, together with Castle Hill, the area was declared a Scheduled Monument in 2004.

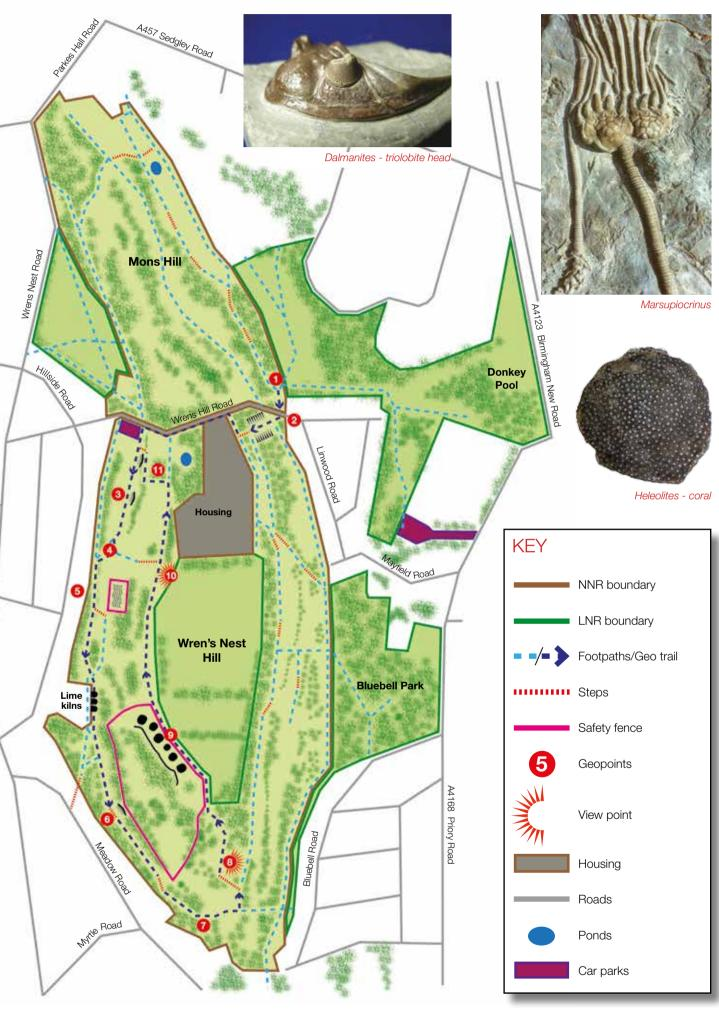












Black Country

UNESCO Global Geopark Project

Geoparks are a unique collection of special landscapes around the world, recognised for their geology, all of which are internationally important.

The Black Country is a place where coral seas, steamy swamps, scorching deserts, icy wastelands, mines and furnaces created unique and wonderful landscapes over 430 million years of geological time.

Between 1600 and the 1960s intensive heavy industry covered most of the area and earned this region international recognition as 'The Workshop of the World', where anything could be designed and made.

This industrialisation saw much of the landscape 'black by day and red by night' due to the coal mining wastes, furnace slag heaps and glow of the furnaces at night.

Today it is an amazing place to explore with many 'hidden gems' of world class natural and man-made wonders. These are classed as individual geosites such as Saltwells Local Nature Reserve within the aspiring Black Country Global Geopark.

If you are looking for more information on the Black Country UNESCO Global Geopark Project or wish to become an ambassador to support our work visit www.blackcountrygeopark.org.uk

Fossil collecting code

For your own safety please
 DO NOT climb on the rock
 exposures. Remain outside of
 safety fenced areas and keep
 to designated paths.



- 2. The use of tools on the reserve is **STRICTLY PROHIBITED**. Never collect fossils directly from rock faces
- 3. Fossils may be collected from the loose material on the ground. Please only take away a few small representative samples.
- 4. For help with identification please contact the warden service or Dudley Museum at the Archives. See contact details in this leaflet.
- 5. Keep a note of the exact location where you found your fossils and if you no longer wish to keep them, please donate them to Dudley Museum at the Archives or the warden service for others to enjoy.

THANK YOU



NATURE CONSERVATION

Today, Wren's Nest is also important for its wildlife interest and supports a diversity of rare flora and fauna. The occurrence of species-rich limestone grassland and ash-elm woodland communities are uncommon in the West Midlands region. Several county rarities are present, including autumn gentian, small scabious, common gromwell, bee and pyramidal orchids. Some of the underground workings have since become a key hibernation site for seven species of protected bat, whilst the locally uncommon white-letter hairstreak butterfly is also present in small numbers.

THE GEOPOINTS TRAIL

Begin your visit at Geopoint **1** on the geological trail north of Wren's Hill Road. Here you will see a sculpture of the Dudley Bug and a mosaic artwork by local primary school children celebrating the 50th anniversary of this National Nature Reserve. At Geopoint **1** you are standing in a north-south linear trench where a large quantity of limestone has been removed. The layers of limestone making up the ancient Silurian sea bed are clearly visible and incline at about 50 degrees.

Cross over the road south and proceed to Geopoint 2 known as the NCC cut. This trench is one of few on site that run east-west and was excavated by the then Nature Conservancy Council in 1977 for the purposes of education and scientific study. As you walk through the trench you pass through 1.3 million years of earth history and can view the many layers of strata which make up the internal structure of the hill. Periodically there are softer clay layers between the more resilient beds of limestone. These are ash-derived deposits from volcanic eruptions which upon settling became trapped in the sea sediments.

Continue to Geopoint 3, take the entrance, into the reserve past the housing and the Caves property on the left. The first thing to notice is the layers of sea bed are now leaning the opposite way because you are now standing on the west side of the hill. The surface texture of this rockface is not caused by wave action but by the action of the Silurian sea creatures moving across and through the soft sediments.

Further along the same path you come to the quarry or reef mounds at Geopoint 4, which is one of the best places on the reserve to look for fossils. Fragments of corals, sea lilies, brachiopods and trilobites can be found in the loose material on the floor of the quarry. Please collect responsibly.

Geopoint **5** is the famous cliff face known as the Ripple Beds. This exposure is of the seabed and is a shallow water deposit made by the action of waves. The distinctive ripple marks can clearly be seen on the surface of the rock face and look especially attractive on a sunny day. Another good spot for collecting is down the steps into the fossil trench below this. Please observe the fossil collecting code elsewhere in this leaflet.

Continue heading south past the lime kilns and on to Geopoint 6 which is a former mine entrance with a fault line that is visible in the rocks. Geopoint 7 is the most southerly tip of the reserve where you can see the two sides of the hill meet.

The climb up the '99 steps' to Geopoint 8 is worthwhile for the views of Dudley Castle, Birmingham and the Clent Hills. The interpretation panel at this point explains why it is known as 'Murchison's View'. Find out who Sir Roderick Murchison was and the part he played in the history of Wren's Nest.

The Seven Sisters Caverns at Geopoint **9** have been subject to engineering works necessary to stabilise the mine and restrict public access. Please call for the latest information prior to your visit.

The trail route concludes with attractive views of the quarry, Ripple Beds and reef mounds at Geopoints **10** and **11**. Looking in a north-westerly direction from Geopoint **10** you will be able to see Sedgley Beacon.

SAFETY INFORMATION

Visitors are requested to remain on designated footpaths and not to enter safety fenced areas. The geological trail route provides good access to all the main features of interest. Due to the engineering works it has been necessary to extend the fencing in certain areas and re-route paths. Please refrain from climbing rock faces. The use of tools is strictly prohibited.

OTHER PUBLICATIONS

The Wildlife of Wren's Nest leaflet

The Limestone Way walk leaflet

For a more detailed explanation of the trail route the Wren's Nest Geological 'A' level field guide is available from the warden service.

PLACES TO VISIT

Dudley Museum has a geological collection and fine display of fossils from Wren's Nest. Toilet facilities available. Admission is free.

Dudley Museum at the Archives Tipton Road Dudley DY1 4SQ

Open Monday to Saturday 10am to 4pm

www.dudley.gov.uk/see-and-do/museums

Dudley town centre has many food outlets and there are public toilets in Castle Street. Alternatively, Dudley Canal & Tunnel Trust has a restaurant café with toilet facilities and is located less than a mile away.

Dudley Canal & Tunnel Trust Birmingham New Road Dudley DY1 4SB

Telephone: 0121 557 6265

Boat trips run Wednesday to Sunday from 10.30am to 3pm (November to February) and Monday to Sunday from 10.30am to 4pm (March to October)

Please call for Christmas and New Year closing times

www.dudleycanaltrust.org.uk

Geological Society - The Black Country Geological Society is based in Dudley and meetings usually take place once a month, lectures being held at The Archives and Local History Service, Tipton Road, Dudley DY1 4SQ

Telephone: 01384 812770

For more information please visit www.bcgs.info

VISITOR INFORMATION

The nature reserve has a team of full time wardens who maintain and care for the site's geological, wildlife and archaeological features. To book a guided walk or group visit, call the senior warden on 01384 812785. To enquire about volunteering with the Friends of Wren's

There is free on site car parking Monday to Friday, 10am to 4pm. Radar locks are in place during these hours. There are no toilet or refreshment facilities at the reserve. However. why not combine your visit to Dudley Museum at the Archives?

The Museum has a geological collection and fine display of fossils from Wren's Nest. Toilet facilities available. Admission is free.



Dudley town centre has many food outlets and there are public toilets in Castle Street. Alternatively, Dudley Canal & Tunnel Trust has a restaurant café with toilet facilities and is located less than a mile away.

CONTACT DETAILS

Wren's Nest National Nature Reserve Wrens Hill Road, Dudley DY1 3SB

More information can be found at

www.dudley.gov.uk/wrensnestnnr

To speak to a warden call **01384 812785** or e-mail wrensnest.country@dudley.gov.uk



